



Haplophyllum patavinum in its relic habitats on the Euganean Hills (northeastern Italy), 300 years after its discovery (1722–2022)

Corrado Tietto¹

I Via Trinità 10, 35020 Pernumia, Padova, Italy

Corresponding author: Corrado Tietto (corrado.tietto@gmail.com)

Academic editor: Lorenzo Peruzzi | Received 6 March 2022 | Accepted 7 April 2022 | Published 12 April 2022

Citation: Tietto C (2022) *Haplophyllum patavinum* in its relic habitats on the Euganean Hills (northeastern Italy), 300 years after its discovery (1722–2022). Italian Botanist 13: 19–26. https://doi.org/10.3897/italianbotanist.13.83174

Abstract

This short paper outlines the discovery and current knowledge of the Euganean populations of *Haplophyllum patavinum* (L.) G.Don, 300 years after this species was found on the Euganean Hills (NE Italy) by botanists Pier Antonio Micheli and Giovanni Girolamo Zannichelli.

Keywords

Colli Euganei, conservation, flora, Pier Antonio Micheli

In June 1722 Florence-born Pier Antonio Micheli, during a walking tour on the Euganean Hills with his Venetian friend Giovanni Girolamo Zannichelli, collected a species previously unknown to science, which was named *Pseudoruta patavina* (Micheli 1729; Zannichelli 1730). The time when Micheli and Zannichelli collected this plant can be inferred from a letter that Antonio Vallisneri (Professor at the University of Padua) wrote to Giuseppe Giorgi, a Florentine physician, dated 5th June 1722 and stored at the National Library of Florence, in the Magliabechi collection. In this letter, Vallisneri reported that Micheli and Zannichelli paid him a visit at home, on their way back from a walking tour which had started the previous day (4th June 1722) on the Euganean Hills, heading to Venice in order to collect algae from the lagoon (Targioni-Tozzetti 1858).

The following year (Tilli 1723), this species was already included in the catalogue of plants grown at the Botanic Garden of Pisa. In this catalogue, Tilli wrote that Micheli found this plant "in agris et locis sterilioribus prope Arquatum, in Agro Patavino, cum Domino Zannichellio detecta fuit" [discovered with Mister Zannichelli among the tilled and barren lands near Arquà, in the District of Padua]. Later, Micheli (1729) characterized the new species with a short description, along with a beautiful iconography, and specifying the place of collection, namely Sassonegro di Arquà, where this species still grows today. In the library of the Botanical Garden of Padua, there is also a watercolor painting of the species, contained in a volume in folio by G.G. Zannichelli that collects the preparatory coloured drawings for his works: it is the first color drawing of this species (Tietto and Chiesura Lorenzoni 2000b).

Linnaeus' (1753) species *Ruta patavina* is based on Micheli's works and his *Pseudo-Ruta* iconography (Fig. 1) was designated by Townsend (1986) as lectotype of the name (Peruzzi et al. 2019). Subsequently de Jussieu (1825) split the genus *Ruta* into *Ruta* and *Aplophyllum* [later corrected by Spach (1849) as *Haplophyllum*]. Eventually, *R. patavina* was attributed to *Haplophyllum* by Don (1831).

Later, this species was found and reported by numerous botanists who visited the Euganean Hills (Béguinot 1911), since this is the only area in Italy where the plant grows spontaneously.

Haplophyllum patavinum (L.) G.Don is an Illyrian species (Dolcher 1956–1957; Townsend 1986; Pignatti et al. 2017), occurring in Italy only in very small areas in the calcareous sectors around Arquà Petrarca near Padua, then in the mountains of Slovenian Karst, Croatia, Bosnia-Herzegovina, Montenegro, north-eastern Albania, Greece, and south-western Romania.

Accordingly, the Euganean Hills mark the westernmost limit of this species range (Cappelletti 1956–1957; Dolcher 1956–1957). These Italian populations are seen as the remains of a wider and continuous past distribution, which became fragmented due to the alternate climate changes in the post-glacial periods.

Haplophyllum patavinum is a pioneer species in the Euganean Hills. It settles on loose, superficial, dry and sunny land, where it grows in small scattered but dense groups on calcareous scree, free from the turf (Fig. 2). Its current habitat is made up of recently abandoned vineyards and orchards, low-density olive groves, tilled land allowed to rest, holes dug for reforestation and agricultural works, small recent landslides, road and path edges and superficially tilled land. These open environments have become increasingly rare on the Euganean Hills, so that the populations of H. patavinum are slowly becoming less dense. Once the vegetation canopy closes, these plants become at first small, weak and devoid of flowers, then within a few years the population disappears. One of the most interesting peculiarities of this species, whose persistence is notably jeopardised by the difficulty to reproduce sexually as well as the major modifications of its habitat, is its capacity to move from areas where its survival has already been compromised to more suitable areas, located at a relatively short distance.

Comparing recent observations with the data published about 20 years ago (Tietto and Chiesura Lorenzoni 2000a; Tietto et al. 2001; Masin and Tietto 2005; Rossi di




Figure 1. Iconography published in Nova Plantarum Genera (Micheli 1729) and designated as lectotype of *Ruta patavina*.



Figure 2. Haplophyllum patavinum (L.) G.Don in the Euganean Hills (Padua).

Schio et al. 2005), reveals that the populations of this species seem significantly depleted. A careful monitoring study carried out during the last three years (2019–2021) detected only nine localities (Fig. 3) out of the ca. 30 previously documented (Fig. 4). In all these localities small groups of plants can be found, due to vegetation closure and to invasive breaking up of the calcareous land to obtain space for new vineyards. Given the peculiar needs of this species, a continuous, weak and superficial disturbance should be carried out, to guarantee its survival. This species is listed as Vulnerable (VU [B1ab (iii) + 2ab (iii)]) in the Red List of threatened vascular plants in Italy (Orsenigo et al. 2020). Considering the new data provided here, *H. patavinum* could qualify for a higher risk category.

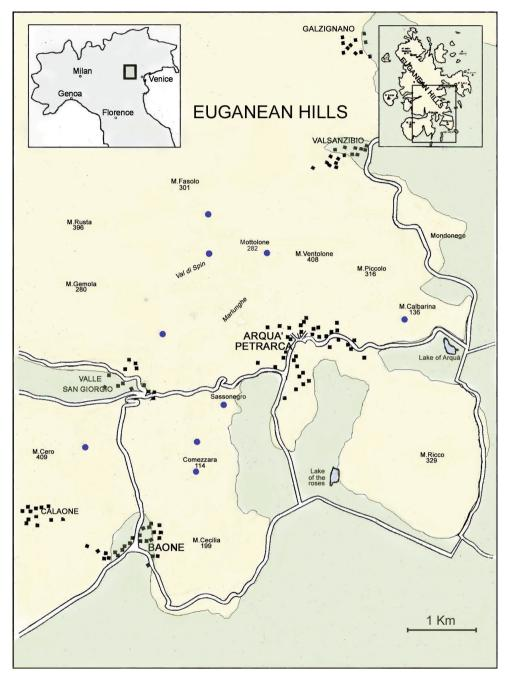


Figure 3. Distribution (blue dots) of *Haplophyllum patavinum* (L.) G.Don in the Euganean Hills (Padua) as resulting from the surveys carried out in the years 2019–2021.

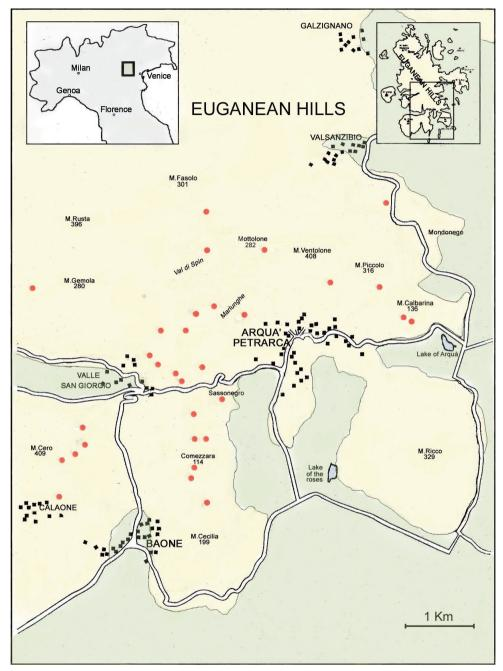


Figure 4. Distribution (red dots) of *Haplophyllum patavinum* (L.) G.Don in the Euganean Hills (Padua) as resulting from the surveys carried out in the years 1999–2005.

Acknowledgements

I am grateful to Lorenzo Peruzzi for his remarks and suggestions. Reviewers are also acknowledged for their suggestions on the original manuscript.

References

- Béguinot A (1911) Flora Padovana, ossia prospetto floristico e fitogeografico delle piante vascolari indigene, inselvatichite o largamente coltivate crescenti nella Provincia di Padova, con notizie storico-bibliografiche sulle fonti della flora ed illustrata da 20 Tavole. Tipografia del Seminario. Padova. Parte 2(fasc. II): 444–445.
- Cappelletti C (1956–1957) Le attuali stazioni di *Ruta patavina* L. e sulla precarietà della loro esistenza. Atti dell'Istituto Veneto di Scienze Lettere ed Arti, Classe Scienze Matematiche e Naturali 115: 93–99.
- Dolcher T (1956–1957) La posizione sistematica e geografica dell'*Haplophyllum patavinum* (L.) G. Don (= *Ruta patavina* L.) e i caratteri delle sue stazioni euganee. Atti dell'Istituto Veneto di Scienze Lettere ed Arti, Classe Scienze Matematiche e Naturali 115: 183–216.
- Don G (1831) A General History of Dichlamydeous plants. Printed for JG and F Rivington. London 1: 780.
- Jussieu de A (1825) Mémoire sur le groupe des Rutacées. Paris, Mémoire du Muséum d'Histoire Naturelle 12: 464.
- Linnaeus C (1753) Species Plantarum. Holmiae 1: 383-384.
- Masin R, Tietto C (2005) Flora dei colli Euganei e della pianura limitrofa. Sapi Editore, Padova. Micheli PA (1729) Nova Plantarum Genera iuxta Tournefortii Methodum Disposita. Typis Bernardi Paperinii, Florentiae, 21–22.
- Orsenigo S, Fenu G, Gargano D, Montagnani TA, Alessandrini A, Bacchetta G, Bartolucci F, Carta A, Castello M, Cogoni D, Conti F, Domina G, Foggi B, Gennai M, Gigante D, Iberite M, Peruzzi L, Pinna MS, Prosser F, Santangelo A, Selvaggi A, Stinca A, Villani M, Wagensommer RP, Tartaglini N, Duprè E, Blasi C, Rossi G (2020) Red list of threatened vascular plants in Italy. Plant Biosystems 155(2): 310–335. https://doi.org/10.1080/11263504.2020.1739165
- Peruzzi L, Galasso G, Domina G, Bartolucci F, Santangelo A, Alessandrini A, Astuti G, D'Antraccoli M, Roma-Marzio F, Ardenghi N, Barberis G, Conti F, Bernardo L, Peccenini S, Stinca A, Wagensommer RP, Bonari G, Iamonico D, Iberite M, Viciani D, Del Guacchio E, Giusso del Galdo G, Lastrucci L, Villani M, Brunu A, Magrini S, Pistarino A, Brullo S, Salmeri C, Brundu G, Clementi M, Carli E, Vacca G, Marcucci R, Banfi E, Longo D, Di Pietro R, Passalacqua NG (2019) An inventory of the names of native, non-endemic vascular plants described from Italy, their loci classici and types. Phytotaxa 410(1): 1–215. https://doi.org/10.11646/phytotaxa.410.1.1

- Pignatti S, Guarino R, La Rosa M (2017) Flora d'Italia. 2nd edn., Vol. 4. New Business Media, Milano, 1088–1089.
- Rossi di Schio E, Tietto C, Chiesura Lorenzoni F (2005) Morfologia, fenologia e distribuzione di *Haplophyllum patavinum* (L.) G. Don sui Colli Euganei. Informatore Botanico Italiano 37(1): 366–367.
- Spach E (1849) Conspectus genus *Haplophyllum*. Annales des Sciences Naturelles, Paris 11(3): 180–181.
- Targioni-Tozzetti G (1858) Notizie della Vita e delle Opere di Pier Antonio Micheli Botanico Fiorentino. Le Monnier, Firenze.
- Tietto C, Chiesura Lorenzoni F (2000a) Distribuzione, morfologia e fenologia di *Haplophyllum* patavinum (L.) G. Don (*Ruta patavina* L.) sui colli Euganei. Lavori Società Veneziana di Scienze Naturali 25: 79–104.
- Tietto C, Chiesura Lorenzoni F (2000b) Giovanni Girolamo Zannichelli in un inedito disegno a colori di *Haplophyllum patavinum* (L.) G. Don (*Ruta patavina* L.). Lavori Società Veneziana di Scienze Naturali 25: 105–108.
- Tietto C, Chiesura Lorenzoni F, Emo-Capodilista E (2001) Segnalazioni Floristiche Italiane: 952. *Haplophyllum patavinum* (L.) G. Don (Rutaceae). Informatore Botanico Italiano 32(1–3) [2000]: 42–43.
- Tilli A (1723) Catalogus Plantarum Horti Pisanii. Typis Regiae Celsitudinis Apud Tartinium & Franchium. Florentiae, 140 pp.
- Townsend CC (1986) Taxonomic revision of the genus *Haplophyllum* (Rutaceae). Hooker's Icones Plantarum. Bentham-Moxon Trustees, Royal Botanic Gardens Kew, London 40(3): 269–270.
- Zannichelli GG (1730) Joannis Jerolimi Zannichelli Opuscola Botanica Posthuma. Typis Dominici Lovisa, Venetiis, 85 pp.